

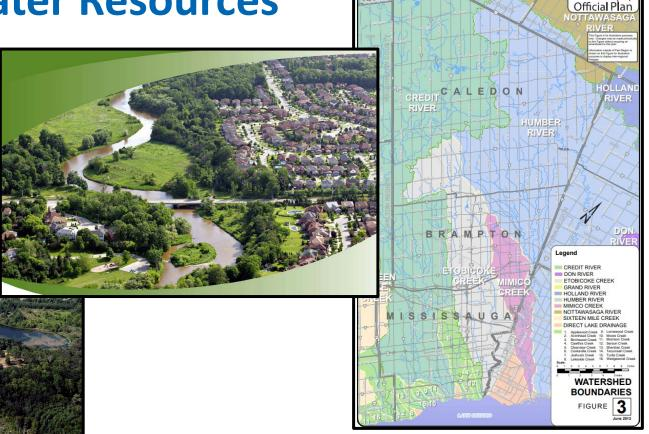
Peel2041+ Regional Official Plan Review and Municipal Comprehensive Review

Water Resources Policy Review and Update

Planning and Growth Management Committee, March 18, 2021 Gail Anderson, MCIP RPP Principal Planner



Water Resources





Provincial Policy Drivers



Lake Simcoe Protection Plan, 2012

 Improve water quality through infrastructure and land management best practices



Great Lakes Protection Act and Strategy, 2015

Lake Ontario protection



Source Water Protection Plans, 2015

Protect sources of municipal drinking water



Stormwater Management, 2016

 Low impact development guidance and stormwater control



Growth Plan, 2019

- Identify a water resource system
- Undertake watershed scale planning




Provincial Policy Statement, 2020

- Identify a water resource system
- Watershed Planning
- Promote green infrastructure
- Manage stormwater effectively

5.4-3



Provincial Policy Drivers: Source Water Protection



Approved Source Protection Plan: CTC Source Protection Region SOURCE PROTECTION

DRINKING WATER OURCE PROTECTION OF THE SOURCE PROTECTION

Source Protection Plans establish policy direction, including land use policies. Municipalities are required to address these policies in Official Plans.





Source Protection Area


Assessment Reports provide the technical background and direction for developing the policies and mapping.



Public and Stakeholder Engagement





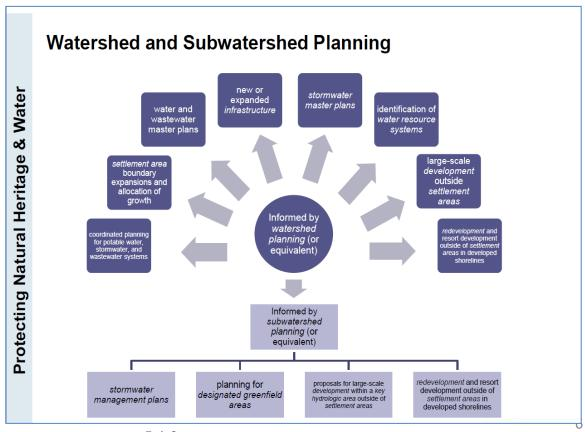




Watershed Planning and Management

Revised Official Plan s.2.2.5 Water Resources System and s.2.2.6 Watersheds

- Identify and protect a water resources system
- Support the preparation and implementation of watershed & subwatershed plans
- Protect water resources based on studies

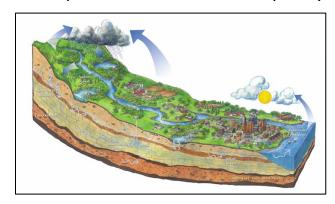






Stormwater Management and Green Infrastructure

New Official Plan s.2.2.7 Stormwater Management

- Watershed approach to manage stormwater
- Require stormwater master plans and management plans
- o Provide guidance on the content of stormwater master plans
- Encourage the use of stormwater management best practices to maintain the natural hydrologic cycle, prevent increased flooding risk, replenish ground water resources and protect, improve or restore water quality









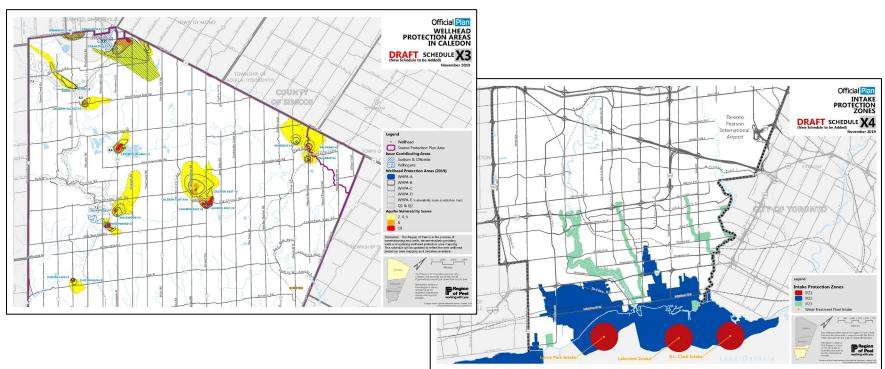
Source Water Protection

New Regional Official Plan s.2.2.8

- Identify vulnerable areas including
 - Wellhead protection areas
 - Highly vulnerable areas
 - Intake protection zones
 - Significant ground water recharge areas
 - Issue contributing areas
- Restrict incompatible land uses and significant drinking water threats.

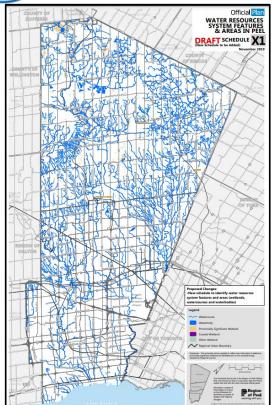


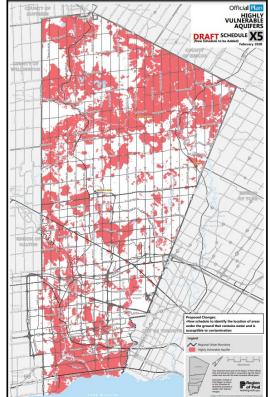
Proposed Mapping – Wellhead Protection Areas and Intake Protection Zones

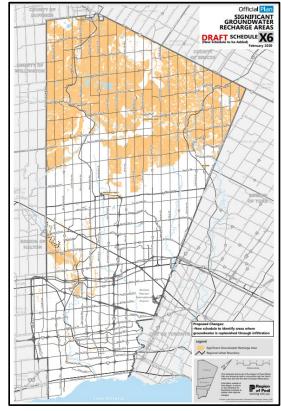




Proposed Mapping – Water Resources System, Highly Vulnerable Aquifers and Significant Groundwater Recharge Areas









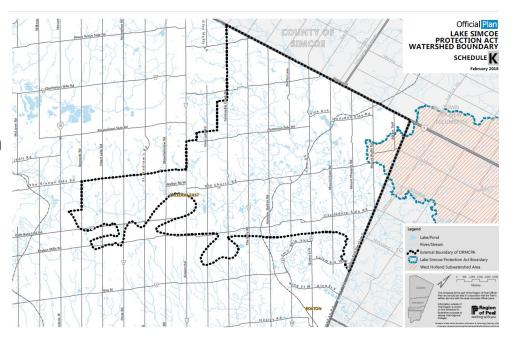
Other Amendments

Updated Lake Ontario Policies s.2.2.9

 Update the references to the strategies which protect the health of Lake Ontario

New Lake Simcoe Policies s.2.2.10

 Reference the relevant policies from the Lake Simcoe Protection Plan.



11

Next Steps/Questions?



- Minor revisions to the overall policies, with the objective of finalizing the draft policies by spring/summer 2021.
- Continued informal stakeholder engagement and consultation.
- Formal consultations, as required under the Planning Act, on the proposed policies.

Contact info:
Gail Anderson
Regional Planning and Growth Management Division
gail.anderson@peelregion.ca